# A Correlation of structural patterns and lithostratigraphy at Otjosondu with the Damara Sequence of the southern Central Zone, Namibia

B. Bühn<sup>1</sup> and I.G. Stanistreet<sup>2</sup>

<sup>1</sup>Mineralogisches Institut der Universität, Am Hubland, D-8700 Würzburg, Germany <sup>2</sup>Geology Department, University of the Witwatersrand, Priv. Bag 3, WITS 2050, Johannesburg, RSA

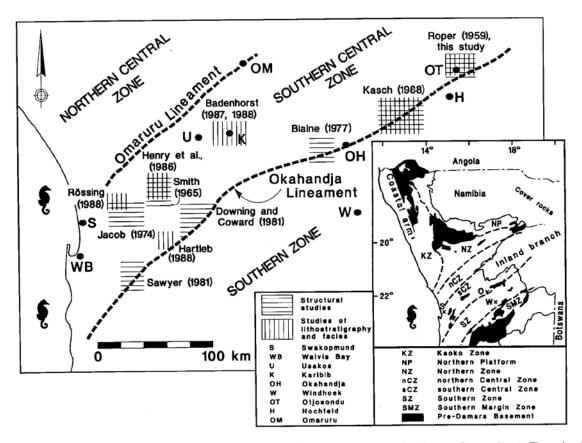
This paper compares the structural development and the lithofacies evolution of the manganese-bearing sedimentary sequence at Otjosondu in the east with that of the Damara Sequence as it is developed laterally along the tectonic strike of the exposed southern Central Zone of the Damara inland branch. Structural patterns of three deformational events can be correlated.  $D_1$  folds are recognised throughout the Central Zone; the  $D_2$  phase is the dominant deformation event in all areas, whereas  $D_3$  patterns increase in their intensity towards the southwest. The facies distribution reflects two major Late Proterozoic transgressions. The first one (base of the Swakop Group) marks the opening of the Adamastor Ocean, in which sequences were deposited on an uneven topography. The second one at the base of the Chuos Formation was associated with the opening of the Khomas Sea which led to a major transgression throughout the area under consideration, and to the development of pelagic shelf Mn and Fe deposits at Otjosondu. The facies differentiation within the Chuos Formation reveals different depositional controls laterally along the shelf platform of the southern Central Zone. The detailed study of deformation patterns and lithostratigraphy confirms the validity of previous broad correlations of the lithologies at Otjosondu with those of the Damara Sequence as a whole.

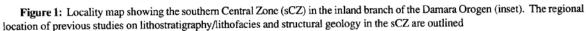
#### Introduction

A comprehensive overview of lithostratigraphy and tectonic patterns throughout the tectonostratigraphic zones of the Damara Belt has been given by Miller (1983b). For the western part of the southern Central Zone (referred to as sCZ) correlation of tectonic pat-

terns has previously been relatively straightforward (e.g. Miller, 1979; Miller, 1983b).

A lithostratigraphic scheme in a broad sense was proposed by SACS (1980) based on work in the well-exposed area to the west of Okahandja (Fig. 1). To the east of Okahandja, however, correlation of sequences mapped in various study areas has been more difficult.





West of Okahandja			Okahandja	East of Okahandja		
Jacob (1974)	Sawyer (1981)	Downing and Coward (1981)	Blaine (1977)	Kasch (1988)	Bühn et al., (1991); Bühn (1991)	
folding	folding and thrusting	folding and thrusting	folding and thrusting	no F <sub>1</sub> folds and thrusts, D <sub>1</sub> simple shear deformation	folding, simple shear	D <sub>1</sub>
parallel to bedding, penetrative	sub-parallel to bedding		in places oblique to bedding	penetrative foliation (s <sub>2</sub> )	sub-parallel to bedding	<sup>\$</sup> 1
recumbent	recumbent	recumbent	recumbent		recumbent and upright	F1
	Е	NW	Е	and the second	NNE	ver- gence
	present		present	present (l2)	present	4
prominent		prominent	prominent	prominent (D <sub>3</sub> )	prominent	D2
present.	weak (s3)	penetrative	penetrative	prominent (s3)	present	<sup>\$</sup> 2
upright, slightly inclined	tight, isoclinal	isoclinal, originally recumbent	recumbent	upright to SE-vergent	tight to isoclinal, upright	F2
tight	tight to isoclinal, steeply inclined to upright (F4,F5)	upright, close, tight	open structures	open (F <sub>4</sub> )	open	F3
NNE, NNW	N-S		northerly	NW	NNW-SSE	plung
crenulation cleavage (s <sub>4</sub> )	schistosity and crenulation cleavage	mineral fabric	no schistosity	weak	not developed	<sup>\$</sup> 3

Table 1: Comparison and correlation of deformation phases and styles along the tectonic strike of the southern Central Zone

This is largely due to the deterioration in exposure towards the sub-Kalahari erosion surface, and to changes in sedimentary facies. In this regard the exposures of the Otjosondu mining district bear important information from the eastern part of the sCZ. In addition, the variably strong metamorphic overprint of the Damaran rocks of the sCZ renders the lateral correlation of depositional sequences difficult. Stratigraphic correlation is therefore based mostly on lithostratigraphic analysis of unconformity-bound, genetically related sequences (Martin, 1965; Hoffmann, 1990). Structural patterns may furthermore be used to distinguish Damaran rocks from older sequences.

During the last decades many authors have studied structural patterns and facies in the west of the sCZ in Namibia (Fig. 1). Knowledge of structural and lithofacies evolution in the eastern part has been increased by recent work of Kasch (1988) east of Okahandja, and of Bühn *et al.* (1991; in press) and Bühn (1991) at Otjosondu. Kasch's findings have not yet been incorporated into the overall pattern of the orogen, and the geological sequence at Otjosondu has only provisionally been correlated with the Damara Sequence by Roper (1959), Martin (1965) and Miller (1983a). This paper focusses in detail on the regional comparison of the eastern and western parts of the sCZ and summarises the structural and sedimentological evolution of areas just north of the Okahandja Lineament.

## Correlation of structural patterns in the sCZ

Three main phases of ductile deformation are developed in the southern Central Zone (Miller, 1983b; Miller and Grote, 1988). In the eastern part of the sCZ we correlate the D<sub>1</sub> event at Otjosondu (Bühn *et al.*, 1991) with the second phase of deformation of Kasch (1988) (Table 1). In both areas this fold generation is associated with a penetrative foliation and a prominent lineation. Structural analyses suggest that these folds are the result of simple shear deformation (Kasch, 1988; Bühn *et al.*, 1991). The F<sub>2</sub> folds of Kasch (op. cit.) have folded an earlier foliation (s<sub>1</sub>), but neither at Otjosondu nor in Kasch's study area is there evidence for earlier folds or thrusts. The deformation phases D<sub>2</sub> to D<sub>4</sub> of Kasch are correlated with D<sub>1</sub> to D<sub>3</sub> at Otjosondu and elsewhere in the sCZ.

Bühn *et al.* (1991) suggested that polyharmonic folding was responsible for upright and recumbent  $F_1$  folds at Otjosondu. This phase produced an  $s_1$  cleavage which is largely parallel or subparallel to bedding with a prominent  $I_1$  lineation developed throughout the sCZ. To the west of Okahandja, folding and thrusting are the main deformation mechanisms of  $D_1$  (Table 1).  $F_1$  folds there are rare and styles have been described as recumbent (Jacob, 1974; Jacob *et al.*, 1983; Blaine, 1977; Downing and Coward, 1981; Sawyer, 1981). This fold generation may go unnoticed where early folds have been reactivated during later compressional phases (Bühn *et* 

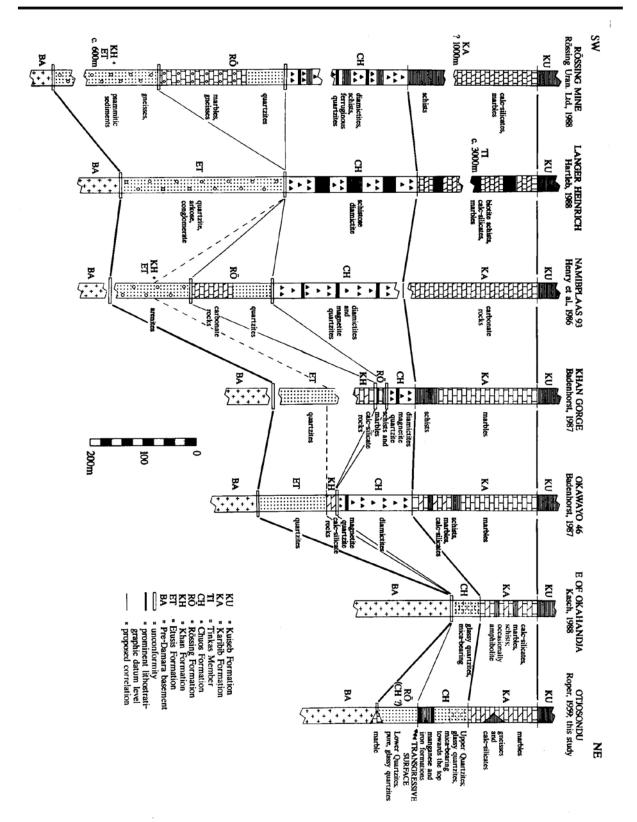


Figure 2: Lithostratigraphic correlation of the Damara Sequence in the southern Central Zone. The Karibib/Kuiseb Formation boundary is used as a datum level for the lithostratigraphic sections. The correlation of part of Kasch's (1988) sequence with the Karibib and the Chuos Formations is an interpretation by the present authors

*al.*, 1991). We correlate this deformation phase with  $D_1$  at Otjosondu. The vergence of  $F_1$  folds varies from east (Blaine, 1977; Sawyer, 1981) through north-northeast (Bühn *et al.*, 1991) to northwest (Downing, 1982) while Smith (1965) recorded northwest-trending  $F_1$  folds. This suggests an overall north-northeast vergence of the  $F_1$  fold structures.

The D<sub>2</sub> phase is the dominant deformation event observed throughout the sCZ (Fig. 2) and other Damaran tectonostratigraphic zones. F<sub>2</sub> folding may be accompanied by thrusting (Miller, 1983b) and an s<sub>2</sub> cleavage is normally well developed. F<sub>2</sub> folds are tight and have been described as varying between recumbent (Blaine, 1977; Downing and Coward, 1981; Coward, 1983) and upright (Smith, 1965; F<sub>3</sub> of Kasch, 1988; Bühn *et al.*, 1991) in attitude.

Superposition of  $D_2$  on  $D_1$  has resulted in dome crescent mushroom patterns in areas where overturned to recumbent  $F_1$  fold styles prevailed (Bühn *et al.*, 1991). The overall northeasterly strike of  $F_2$  folds is prominent in all study areas as mentioned previously.

The intensity of the  $D_2$  event appears to decrease from the west to the east. Sawyer (1981) and Downing and Coward (1981) reported tight, isoclinal D<sub>3</sub> structures in the west, whereas in the eastern parts open F<sub>3</sub> folds (equivalent to the fourth deformation event of Kasch, 1988) are represented as broad, open undulations (Table 1). D<sub>2</sub> structures plunge to the north in the west (Jacob, 1974; Blaine, 1977; Sawyer, 1981).and more to the northwest in the east (F<sub>4</sub> of Kasch, 1988; Bühn et al., 1991 ). The decreasing intensity of the  $D_3$  event is also manifested by the lack of an associated s<sub>3</sub> schistosity at the eastern end of the exposed part of the sCZ (Blaine, 1977; D<sub>4</sub> of Kasch, 1988; Bühn *et al.*,1991; Bühn, 1991), whereas a well-developed s<sub>3</sub> fabric was observed in the west by Sawyer (1981) and Downing and Coward (1981).

Although it may be considered possible that pre-Damaran structures have been completely obliterated by Damaran deformation, one should expect at least relic textures or refolded folds in pre-Damaran lithologies. We thus use the lack of pre-Damaran structures as a further justification for the correlation of the Otjosondu units with the Damara Sequence.

# Correlation of the Damara Sequence in the sCZ

Lateral changes in facies along the tectonic strike of the sCZ are illustrated on the correlation diagram of Figure 2. The early Damaran Nosib Group (Etusis and Khan Formations) is developed only in the west of the inland branch. The fluvial deposits of the Etusis Formation (Miller, 1983b) and the overlying Khan Formation pinch out eastwards (Porada, 1983). Henry *et al.* (1986) pointed out that all pre-Karibib formations of the sCZ decrease in thickness towards the northeast. Using the terminology of Henry *et al.* (1990), this also applies to all synrift units of the inland branch (Nosib Group, Rössing Formation) and the early postrift Chuos Formation.

The Rössing Formation is non-uniformly developed in the sCZ and pinches out locally against older units and basement lithologies (Fig. 2). This indicates that the marine transgression related to the opening of the Pan-African South Atlantic (Henry *et al.*, 1988; Adamastor Ocean of Hartnady *et al.*, 1985) interacted with an uneven fault-block topography associated with the continuing rifting in the inland branch. The Lower Quartzite unit at Otjosondu may represent a shallowwater facies equivalent of the thin-bedded quartz-rich sandstones developed in the Rössing Formation of the western inland branch.

A well-defined unconformity is developed at the base of the Chuos Formation in the western inland branch (Fig. 2). This unconformity is interpreted by Henry *et al.* (1990) as another continental break-up unconformity, related to the initiation of oceanic crust in the Khomas Sea. We correlate this transgressive event with the sudden change from shallow-marine quartz-arenites to pelagic manganostones and ironstones at Otjosondu (Bühn *et al.*, in press). For the area east of Okahandja, we envisage correlation of Kasch's (op. cit.) "coarsegrained quartzite" unit with this major transgression, in this case over pre-Damaran basement rocks.

The Karibib Formation appears to be more uniform along strike with changes in thickness representing the only major lateral variation. Carbonate rocks with intercalated pelite horizons are predominantly developed within this unit. Lithostratigraphic comparison strongly invokes correlation of Kasch's (op. cit.) carbonate unit with the Karibib Formation. The uniform development of the Karibib Formation suggests deposition on a stabilised shelf with a smooth topography, indicating that sedimentation has largely levelled the previously irregular footwall topography. For this reason, the top surface of the Karibib Formation has been chosen as a lithostratigraphic datum level in Figure 2. The Kuiseb Formation consists of pelitic and psammitic sediments throughout the area. Kasch (1988) has given a threefold subdivision of this formation east of Okahandja based on structural evidence.

#### Correlation of the Chuos Formation in the sCZ

The correlation of the manganostone- and ironstonebearing sequence at Otjosondu with the Chuos Formation has previously been proposed by Roper (1959), Martin (1965) and Miller (1983a) on general grounds. Henry *et al.* (1986) gave evidence for a prominent erosion surface at the base of the Chuos Formation which cuts down into various lithostratigraphic levels even in a single study area, notably even into pre-Damaran basement rocks. This is also apparent on a regional scale in Figure 3, which shows the Chuos Formation overlying Rössing lithologies (at Rössing Mine, Namibplaas 93, Krantzberg and, we conclude, at Otjosondu), Etusis

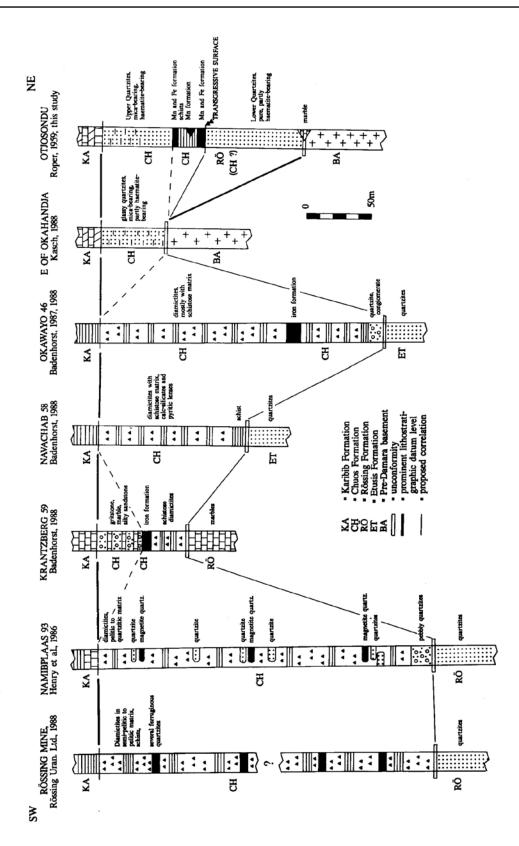


Figure 3: Facies correlation of the Chuos Formation in the southern Central Zone. The erosion surface beneath the Chuos Formation cuts down into various lithologies, i.e. Etusis Formation, Rössing Formation and pre-Damaran basement, respectively. The Chuos/Karibib Formation boundary has been used as a datum level

Formation quartzites (at Navachab and Okawayo) or basement rocks (east of Okahandja), respectively. The Lower Quartzite unit at Otjosondu is correlated with the Rössing Formation although its correlation with early Chuos quartzitic rocks of Henry et al. (1988) and Badenhorst (1987, 1988) is also possible. Manganese and iron formations at Otjosondu correspond with iron formations and magnetite quartzites throughout the sCZ. The opening of the Khomas Sea propagated eastwards (Stanistreet et al., 1991; Bühn et al., in press) and this explains the initial deposition of deeper-water iron formations in the west and shallower-water manganese formations on the outer shelf at Otjosondu (Blibo et al., in press). Impure sandstones and iron formations, which developed within the Mn and Fe-bearing horizon at Otjosondu, are considered to be facies equivalents of the bedded feldspar-quartzites and iron-rich quartzites described by Henry et al. (1986) from the western portions.

The Upper Quartzite unit overlying the manganese and iron formations at Otjosondu is not developed in the western end of the inland branch. A unit of "gritstones" and silty sandstones was however reported by Badenhorst (1988) in an equivalent part of the sequence from Krantzberg in the Karibib area (Fig. 3). We correlate the Upper Quartzites at Otjosondu with the basal quartzite of Kasch (1988), which would explain the absence of Chuos Formation iron and manganese formations in his profile. This again indicates the irregularity of the gneissic basement topography, probably reflecting tilted fault blocks. The glaciomarine mixtite layers of the western Chuos Formation thin towards the northeast and the clast sizes in the mixtites decrease (Henry et al., 1986). A diamictite facies is not developed at Otjosondu nor in the whole area east of Okahandja, which may reflect the areal distribution of ice sheets and ice shelves on land and within the Adamastor Ocean and the Khomas Sea.

## Conclusions

All deformation phases at Otjosondu can be correlated with Damaran deformation patterns elsewhere in the Central Zone in terms of both styles and trends.  $F_1$ and  $F_2$  folding becomes less intense towards the north, whereas  $F_3$  folding intensity decreases towards the east. We attribute these deformation events to the closure of the Khomas Sea and the Adamastor Ocean, respectively.

Facies developments, both on a large scale within the Damara Sequence as a whole and on a smaller scale within the Chuos Formation, can be correlated from the eastern exposed portions of the sCZ to the west. Pre-Karibib formations decrease in thickness or pinch out towards the east and exhibit a facies differentiation along the tectonic strike of the sCZ. This is attributed to the eastward-propagating rift of the Damara inland branch and to the prominent erosion surface underlying

Chuos Formation lithologies. We conclude that previous attempts to correlate the Otjosondu Sequence with the Damara Sequence as a whole are fully validated in detail both on the grounds of tectonic patterns and the lithostratigraphic/lithofacies development.

### Acknowledgements

Funding by the Geological Survey of Namibia and the Deutsche Forschungsgemeinschaft is gratefully acknowledged. Thanks are due to Martin Okrusch, Peter and Christine Kukla and to Guy Charlesworth for their discussions and comments on an earlier draft of the manuscript. K.-H. Hoffmann and K. Kasch provided stimulating discussions in the field on alternative views concerning the status of the sequence to the immediate east of Okahandja and at Otjosondu.

#### References

- Badenhorst, F.P. 1987. Lithostratigraphy of the Damara sequence in the Omaruru area of the northern Central Zone of the Damara Orogen and a proposed correlation across the Omaruru Lineament. *Communs. geol. Surv. S.W.Afr./Namibia*, **3**, 3-8.
- Badenhorst, F.P. 1988. The lithostratigraphy of the Chuos mixtite in part of the southern Central Zone of the Damara Orogen, South West Africa. *Communs.* geol. Surv. S.W.Afr./Namibia, 4, 103-110.
- Blaine, J.L. 1977. Tectonic evolution of the Waldau ridge structure and the Okahandja Lineament in part of the Central Damara Orogen, west of Okahandja, South West Africa. *Bull. Prec. Res. Unit, Univ. Cape Town*, **21**, 99 pp.
- Bühn, B. 1991. Genesis and tectonothermal evolution of late Proterozoic stratiform manganese deposits at Otjosondu, Damara Belt, east central Namibia. Ph.D. thesis, Univ. Würzburg, 231 pp.
- Bühn, B., Stanistreet, I.G. and Charlesworth, E.G. 1991. Multiple deformation patterns in the Otjosondu Manganese mining area, eastern Damara Belt, Namibia. *Communs. geol. Surv., Namibia*, 7, 15-19.
- Bühn, B., Stanistreet, I.G. and Okrusch, M. (in press). Late Proterozoic outer shelf manganese and iron deposits at Otjosondu, Namibia, related to Damaran oceanic opening. *Econ. Geol.*, 87.
- Coward, M.P. 1983. The tectonic history of the Damara Belt. In: Miller, R.McG., Ed., Evolution of the Damara Orogen of South West Africa/Namibia. *Spec. Pubn geol. Soc. S.Afr.*, **11**, 409-421.
- Downing, K.N. 1982. Evolution of the Okahandja Lineament and its significance in Damaran Tectonics (Namibia). Ph.D. thesis, Univ. Leeds, 242 pp.
- Downing, K.N. and Coward, M.P. 1981. The Okahandja Lineament and its significance for Damaran tectonics in Namibia. *Geol. Rdsch.*, 70, 972-1000.
- Hartleb, J.W.O. 1988. The Langer Heinrich Uranium Deposit, South West Africa/Namibia. *In*: Gabelman,

J.W., Ed., *Unconventional Uranium Deposits*. Ore Geol. Rev., **3**, 277-287.

- Hartnady, C., Joubert, P. and Stowe, C. 1985. Proterozoic crustal evolution in southwestern Africa. *Epi*sodes, 8, 236-244.
- Henry, G., Stanistreet, I.G. and Maiden, K.J. 1986. Preliminary results of a sedimentological study of the Chuos Formation in the Central Zone of the Damara Orogen: evidence for mass flow processes and glacial activity. *Communs. geol. Surv., SWA/Namibia*, 2, 75-92.
- Henry, G., Stanistreet, I.G. and Maiden, K.J. 1988. Timing of continental breakup in the Damara Orogen
  A review and discussion. *Ext. abstr., Geocongress* '88, Durban, geol. Soc. S.Afr., 267-270.
- Henry, G., Clendenin, C.W., Stanistreet, I.G. and Maiden, K.J. 1990. Multiple detachment model for the early rifting stage of the Late Proterozoic Damara Orogen in Namibia. *Geology*, **18**, 67-71.
- Hoffmann, K.H. 1990. Sedimentary depositional history of the Damara Belt related to continental breakup, passive to active margin transition and foreland basin development. *Ext. abstr., Geocongress: 90, Cape Town, geol. Soc. S.Afr.*, 250-253.
- Jacob, R.E. 1974. Geology and metamorphic petrology of part of the Damara Orogen along the lower Swakop River, South West Africa. *Bull. Precamb. Res. Unit, Univ. Cape Town*, **17**, 185 pp.
- Jacob, R.E., Snowden, P.A. and Bunting, F.J.L. 1983. Geology and Structural Development of the Tumas Basement Dome and its Cover Rocks. *In*: Miller, R.McG., Ed., *Evolution of the Damara Orogen of South West Africa/Namibia*. Spec. Pubn geol. Soc. S.Afr., **11**, 157-172.
- Kasch, K.W. 1988. Lithostratigraphy and structural geology of the upper Swakop River area east of Okahandja, SWA/Namibia. *Communs. geol. Surv. SWA/ Namibia*, 4, 59-66.
- Martin, H. 1965. The Precambrian geology of South West Africa and Namaqualand. *Precamb. Res. Unit, Univ. Cape Town*, 159 pp.
- Miller, R.McG. 1979. The Okahandja Lineament, a fundamental tectonic boundary in the Damara Orogen of South West Africa/Namibia. *Trans. geol. Soc.*

S.Afr., 82, 349-361.

- Miller, R.McG. 1983a. Economic implications of Plate Tectonic Models of the Damara Orogen of South West Africa/Namibia. Spec. Pubn geol. Soc. S.Afr., 11, 385-396.
- Miller, R.McG. 1983b. The Pan-African Damara Orogen of South West Africa/Namibia. *In*: Miller, R.McG., Ed., *Evolution of the Damara Orogen of South West Africa/Namibia*. Spec. Pubn geol. Soc. S.Afr., **11**, 431-515.
- Miller, R.McG. and Grote, W. 1988. *Geological map of the Damara Orogen, 1 :500 000.* Geological Survey, Windhoek.
- Porada, H. 1983. Geodynamic model for the geosynclinal development of the Damara Orogen, Namibia! South West Africa. *In*: Martin, H. and Eder, F.W., eds, *Intracontinental Fold Belts*. Springer Verlag, 503-542.
- Roper, H. 1959. The Geology of the Otjosondu manqanese area, South West Africa. Unpubl. Ph.D. thesis, Univ. of the Witwatersrand, Johannesburg, 164 pp.
- Rössing Uranium Ltd. 1988. Aspects of the Regional, Detailed and Applied Geology of the Rössing Uranium Mine. *Excursion Guide, geol. Soc. Namibia*, 50 pp.
- SACS (South African Commitee for Stratigraphy) (1980). The Damara Sequence, p. 415-438. In: Kent, L.E. Comp., The Stratigraphy of South Africa, Part 1. Lithostratigraphy of the Republic of South Africa, South West Africa/Namibia and the Republics of Bophuthatswana, Transkei and Venda. Handb. geol. Surv. S.Afr., 8, 690 pp.
- Sawyer, E.W. 1981. Damaran structural and metamorphic geology of an area south-east of Walvis Bay, SWA/Namibia. *Mem. geol. Surv. SWA/Namibia*, 7, 94 pp.
- Smith, D.A.M. 1965. The geology of the area around the Khan and Swakop Rivers in South West Africa. *Mem. geol. Surv. S.Afr., SWA Ser.*, **3**, 113 pp.
- Stanistreet, I.G., Kukla, P.A. and Henry, G. 1991. Sedimentary basinal responses to a Late Precambrian Wilson Cycle: The Damara Orogen and Nama Foreland, Namibia. J. Afr. Earth Sci., 13, 141-156.